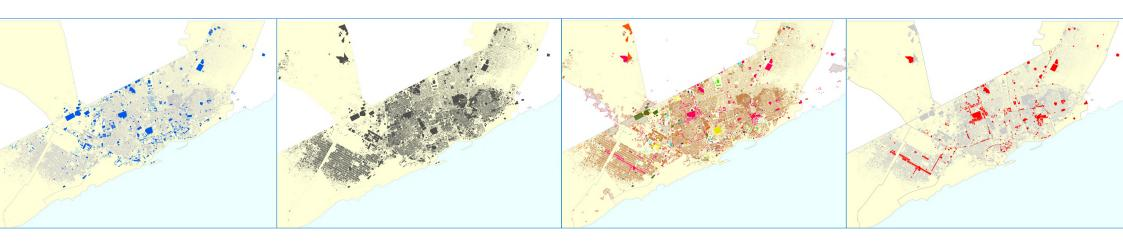
URBAN ANALYSIS OF MOGADISHU

The urban analysis provides general information and helps to develop a basic spatial understanding of the city of Mogadishu, including its main characteristics and composition.



MOGADISHU URBAN CONSULTATION

January 19-20, 2014 Mogadishu







MOGADISHU URBAN ANALYSIS

The designation employed and the presentation of the material in this publication do not imply the expression of any opinion whatsoever on the part of the Secretariat of the United Nations concerning the legal status of any country, territory, city or area, or its authorities, or concerning delimitation of its frontiers or boundaries, or regarding economic system or degree of development. The analysis plans do not necessarily reflect the views of the United Nations Human Settlements Programme (UN-Habitat), the Governing Council of UN-Habitat or its Member States.

This publication is the result of the project 'Support to Regional Benadir Administration's Central Department of Urban Planning' implemented in technical cooperation between the UN-Habitat Somalia Programme and the Mogadishu Department of Urban Planning (DUP). The data contained in the urban analysis was collected during GPS surveys by UN-Habitat Somalia during 2010-2012 and by the Mogadishu Department of Urban Planning (DUP) during 2013.

The spatial analysis provides general information and helps to develop a basic spatial understanding of the city of Mogadishu, including its main characteristics and composition. Data contained on those maps is not warranted to be error free and should not be used for planning purpose. The maps are a basic tool for strategic urban planning and require further detailed sectoral analysis.

This publication was prepared by Pinar Caglin, James Osundwa, Abdishakur Awil Hassan and Anna Sobczak. Graphics by the UN-Habitat Somalia Programme.

Satellite image provided by GeoEye © 2013 GeoEye. ALL RIGHTS RESERVED.

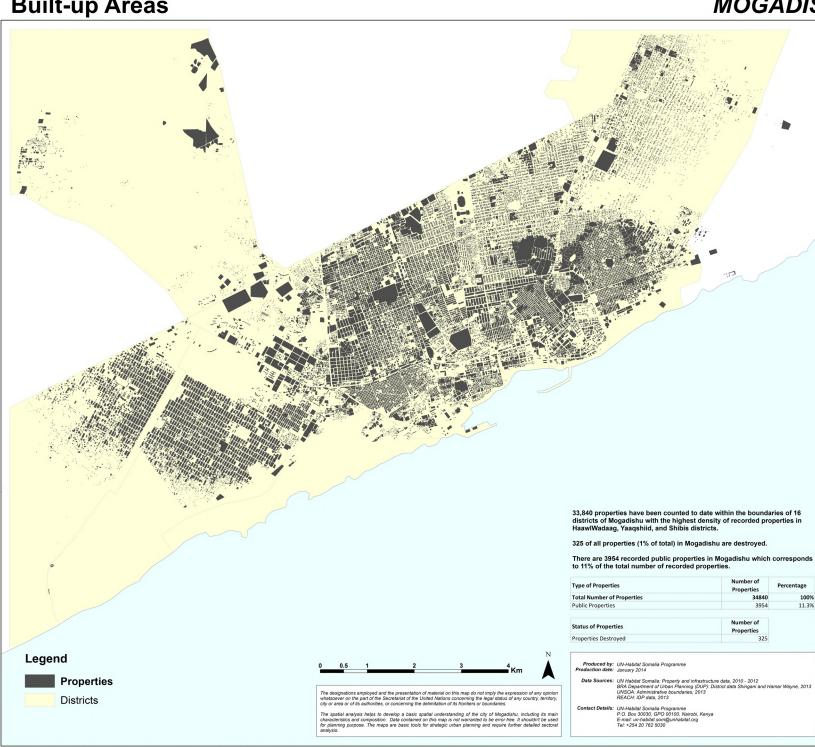
Nations Human Settlements Programme (UN-Habitat) P.O.Box 30030, GPO 00100, Nairobi, Kenya

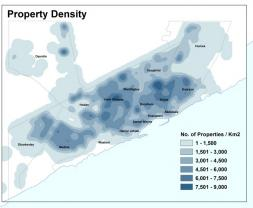
Fax: + (254) 20 762 4060 Tel.: + (254) 20 762 5030

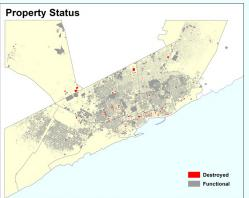
e-mail: un-habitat.som@unhabitat.org

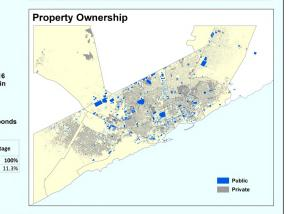
Built-up Areas

MOGADISHU URBAN ANALYSIS













Data Sources: UN Habitat Somalia: Property and infrastructure data, 2010 - 2012

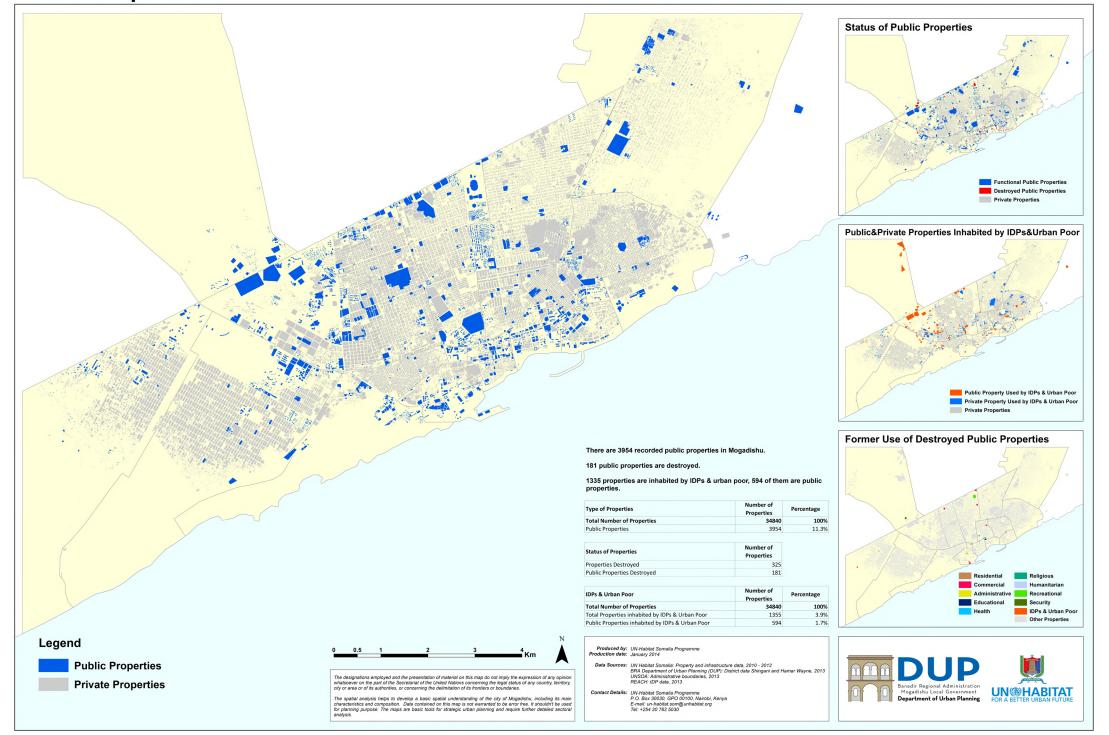
BRA Department of Urban Planning (DUP): District data Shingani and Hamar Wayne, 2013

UNSOA: Administrative boundaries, 2013

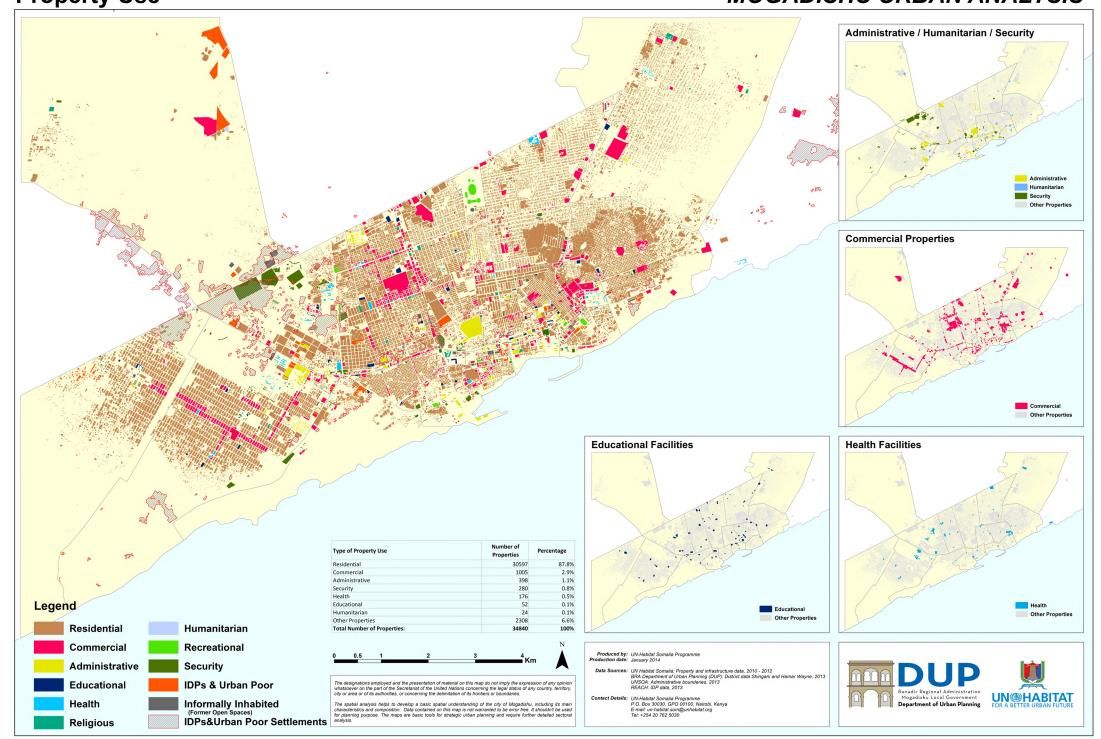
REACH: IDP data, 2013

Contact Details: UN-Habitat Somalia Programme P.O. Box 30030, GPO 00100, Nairobi, Kenya E-mail: un-habitat.som@unhabitat.org Tel: +254 20 762 5030

Public Properties

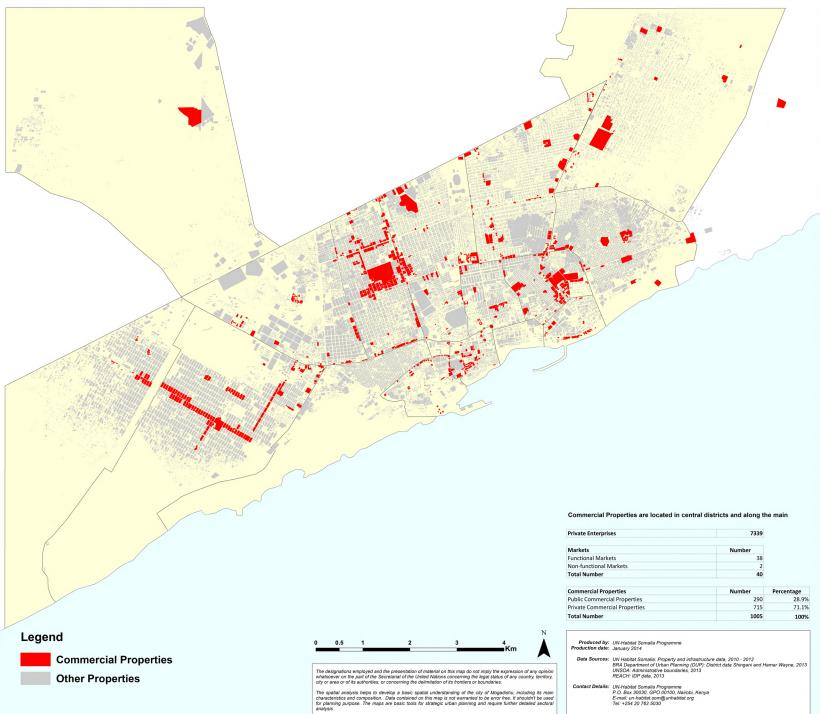


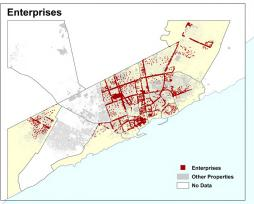
Property Use



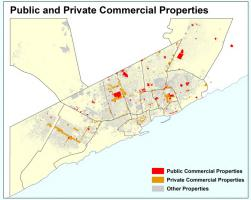
Commercial Properties

MOGADISHU URBAN ANALYSIS













Contact Details: UN-Habitat Somalia Programme P.O. Box 30030, GPO 00100, Nairobi, Kenya E-mail: un-habitat. som@unhabitat.org Tel: +254 20 762 5030

Educational Facilities

Primary / Secondary School

No Data

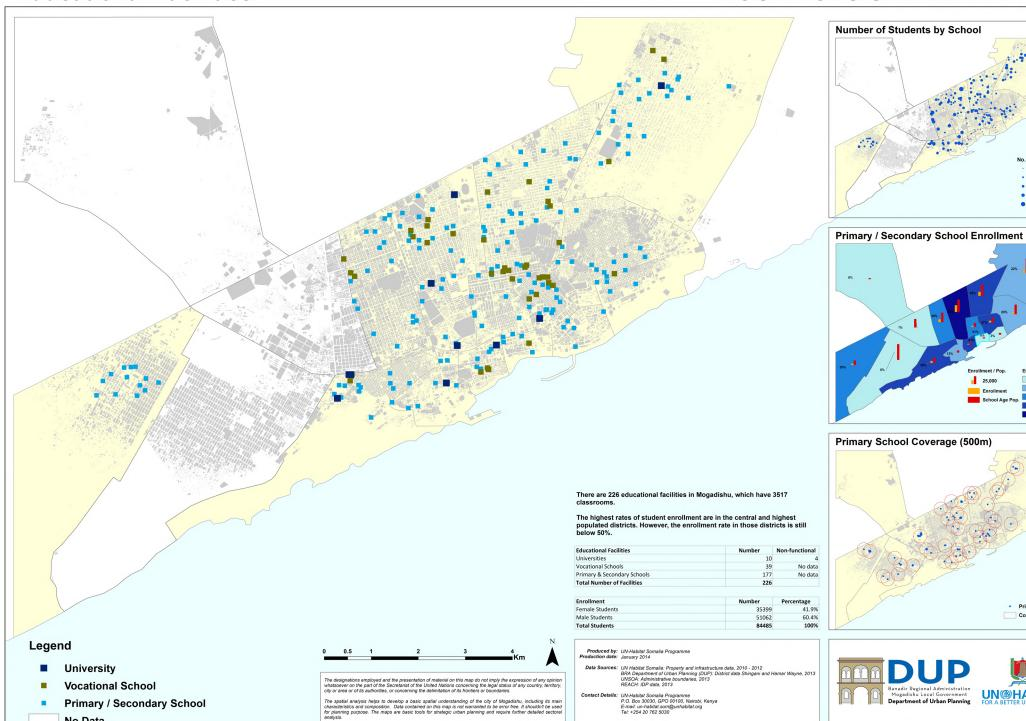
MOGADISHU URBAN ANALYSIS

• 151 - 450 • 451 - 900 9001 - 3,500 9 3,501 - 8,500

> 0 - 3 4 - 22 23 - 31 32 - 41

Primary School

Coverage (500m)

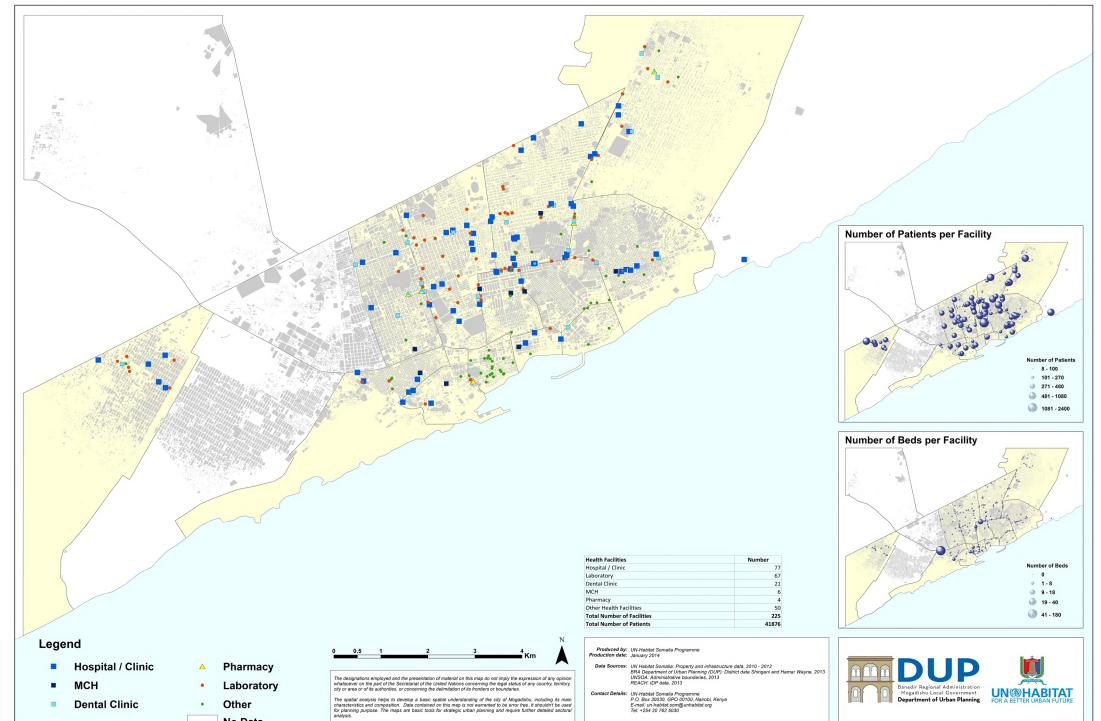


E-mail: un-habitat.som@unhabitat.org Tel: +254 20 762 5030

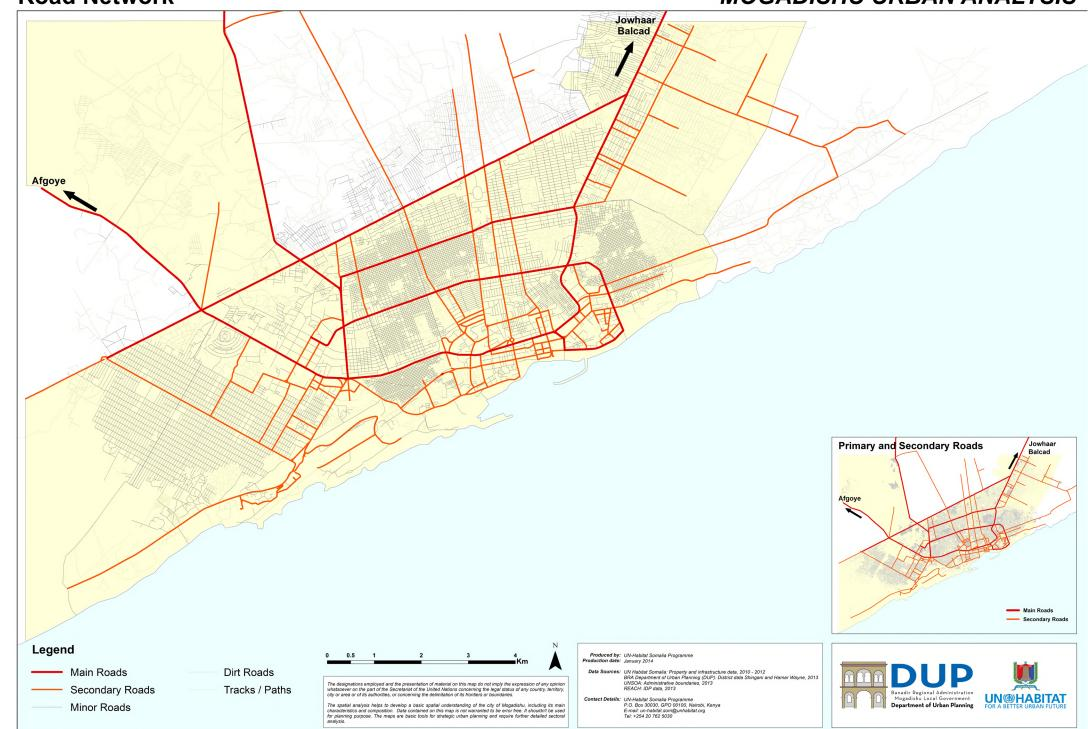
Health Facilities

Dental Clinic

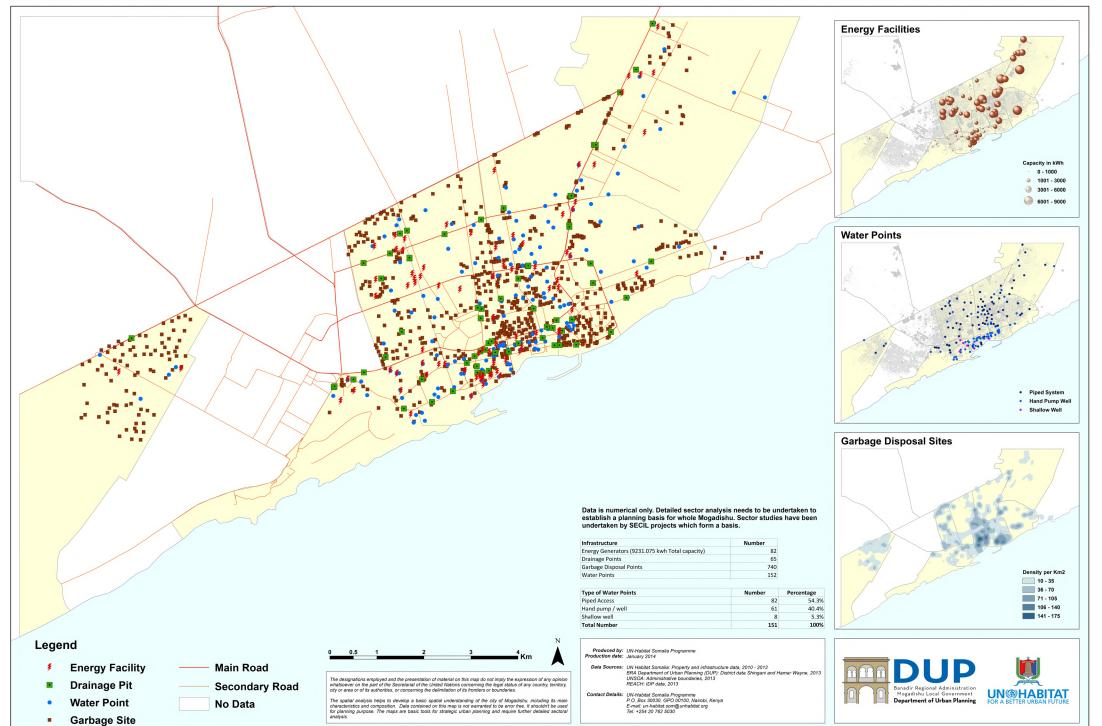
No Data



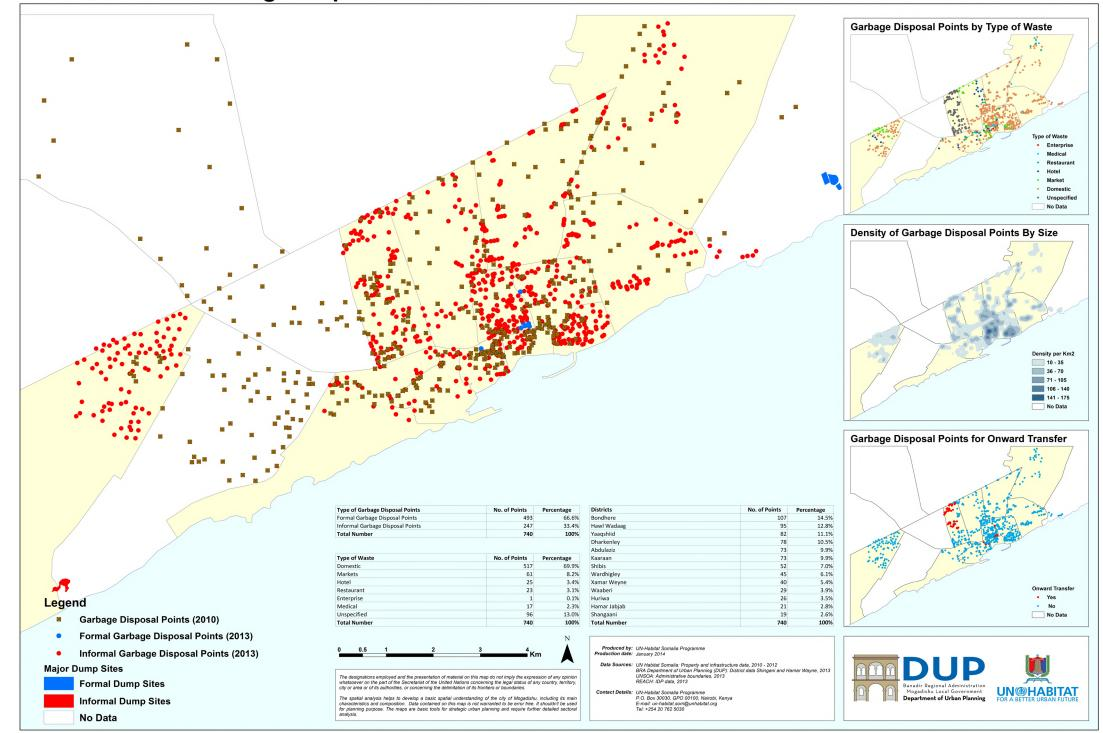
Road Network



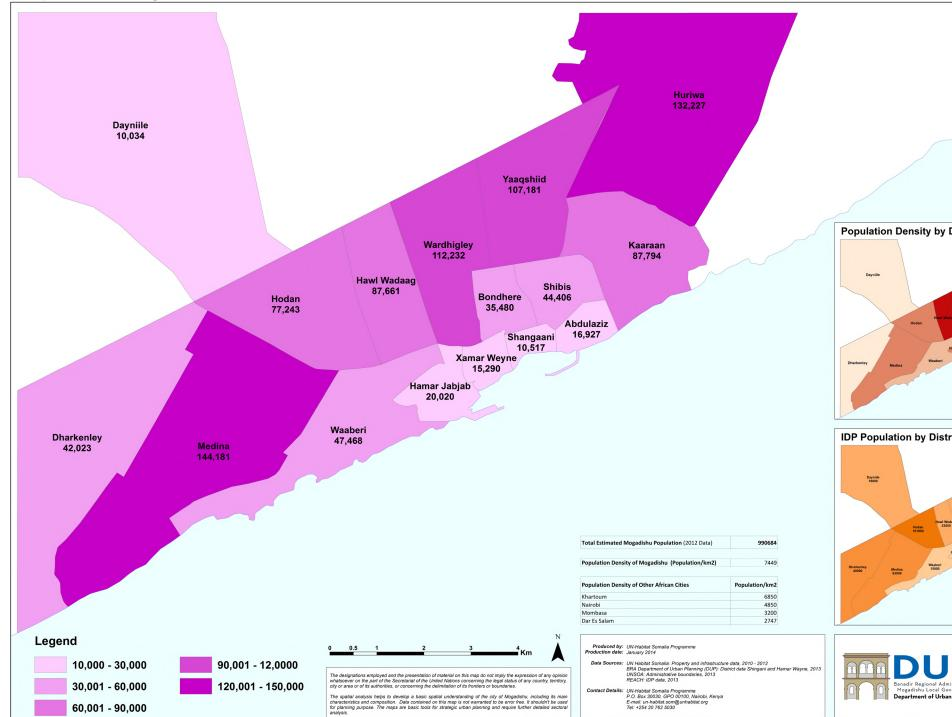
Infrastructure

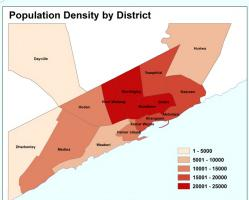


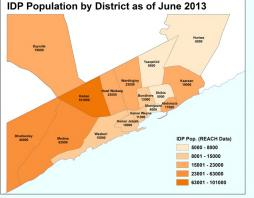
Distribution of Garbage Disposal Points



Population by District



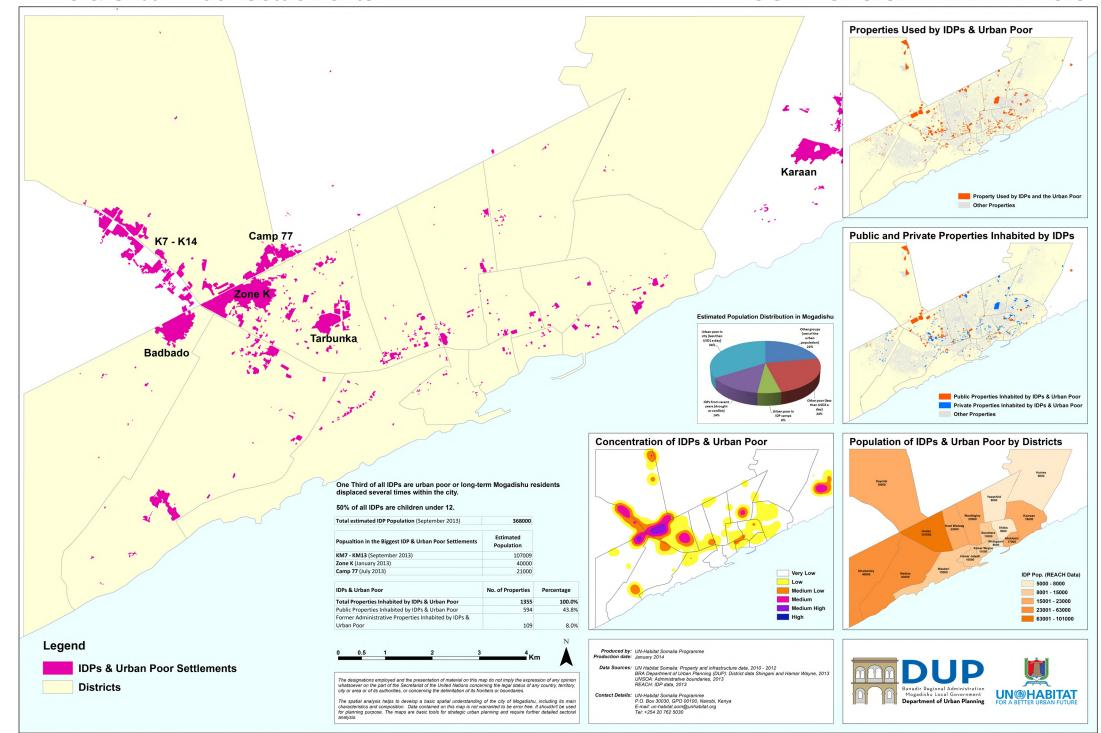






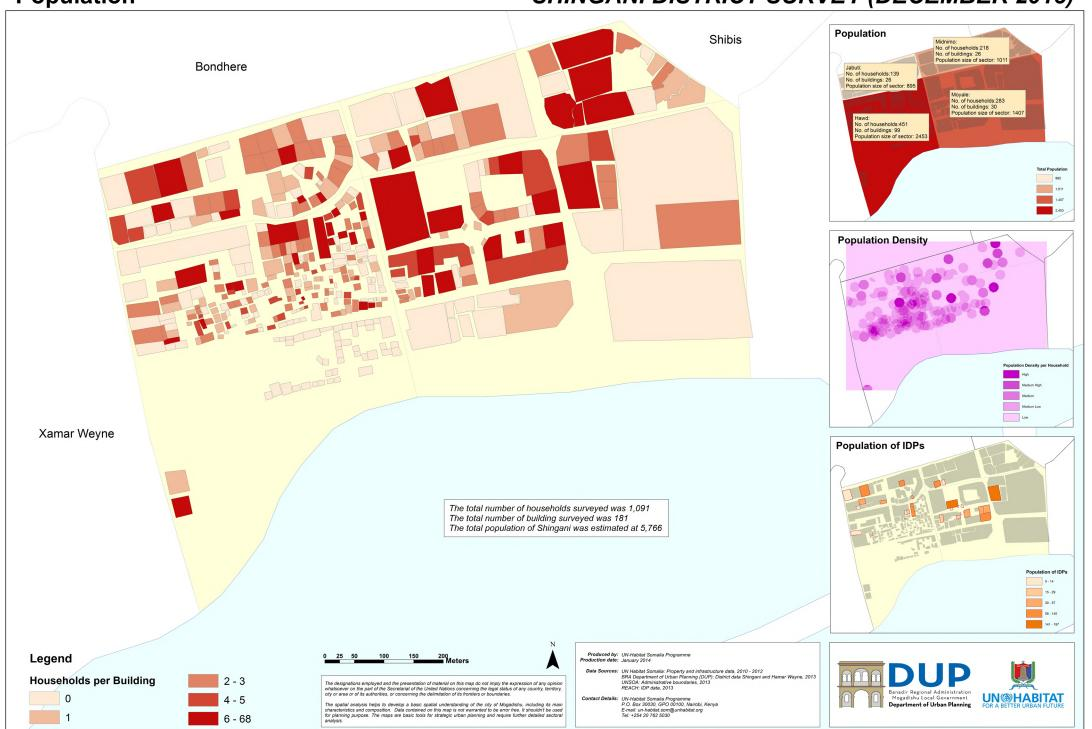


IDPs & Urban Poor Settlements



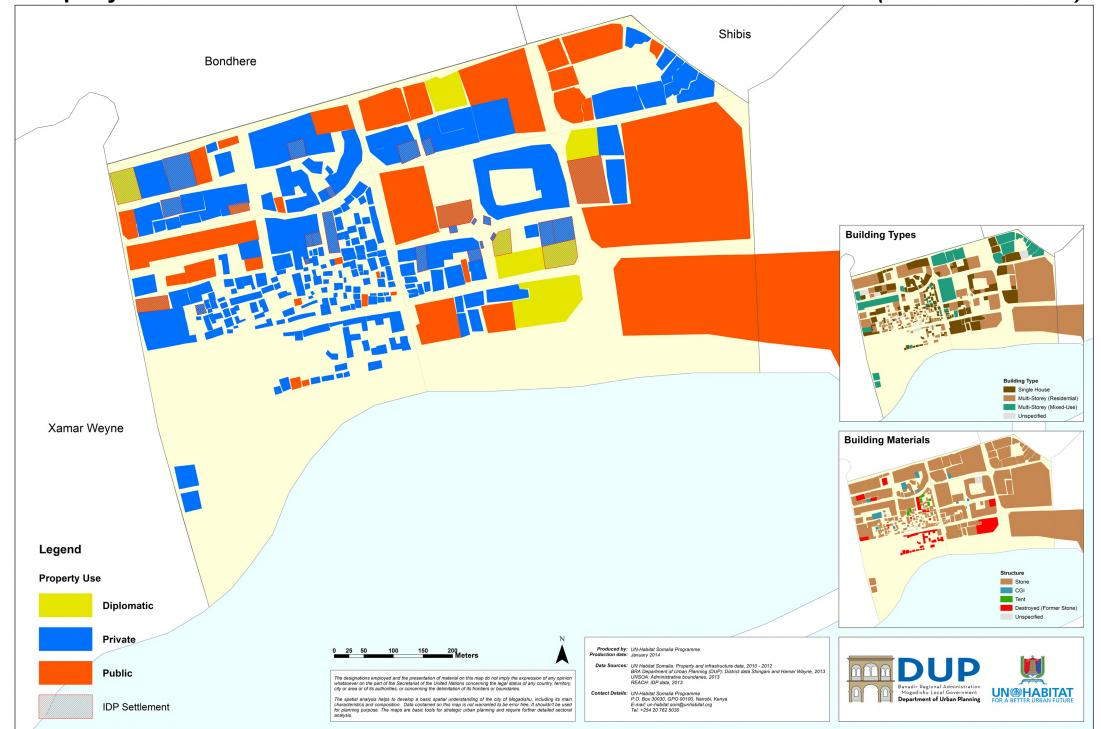
Population

SHINGANI DISTRICT SURVEY (DECEMBER 2013)

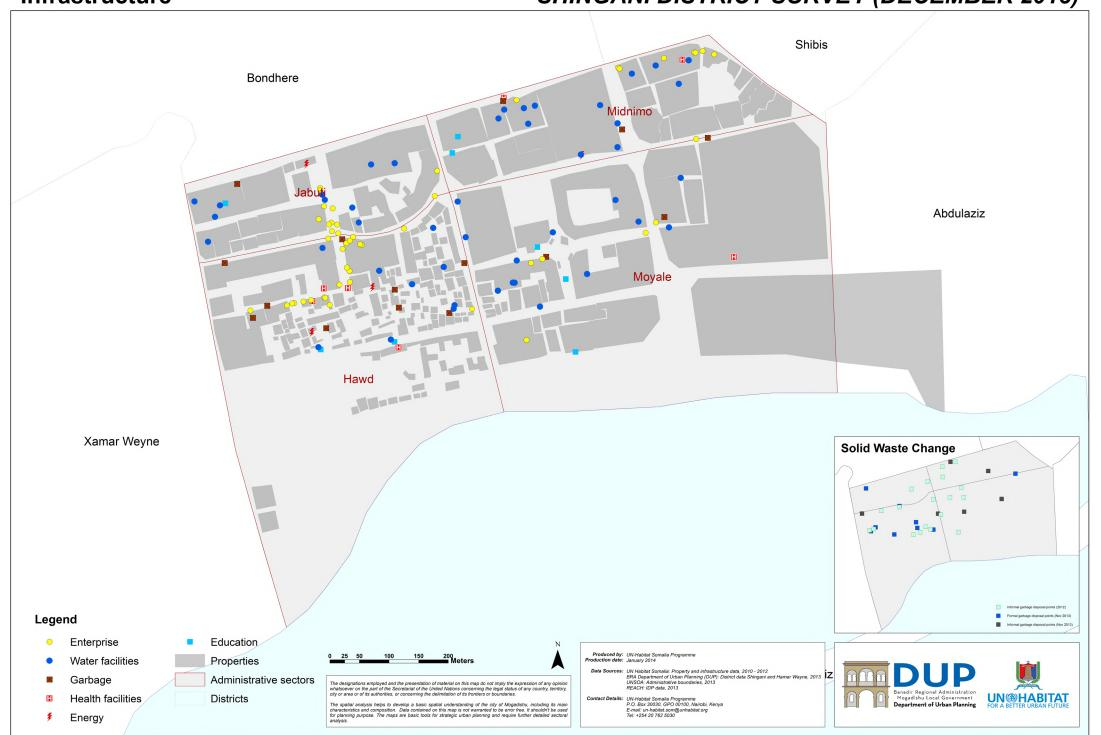


Property Use

SHINGANI DISTRICT SURVEY (DECEMBER 2013)



SHINGANI DISTRICT SURVEY (DECEMBER 2013)



About this publication:

This publication is the result of the project 'Support to Regional Benadir Administration's Central Department of Urban Planning' implemented in technical cooperation between the UN-Habitat Somalia Programme and the Mogadishu Department of Urban Planning (DUP). The data contained in the urban analysis was collected during GPS surveys by UN-Habitat Somalia during 2010-2012 and by the Mogadishu Department of Urban Planning (DUP) during 2013. The spatial analysis provides general information and helps to develop a basic spatial understanding of the city of Mogadishu, including its main characteristics and composition.

Nations Human Settlements Programme (UN-Habitat)

P.O.Box 30030, GPO 00100, Nairobi, Kenya

Fax: + (254) 20 762 4060 Tel.: + (254) 20 762 5030

e-mail: un-habitat.som@unhabitat.org





